

# CHAMPAIGN COUNTY BOARD ENVIRONMENT and LAND USE COMMITTEE (ELUC) AGENDA

County of Champaign, Urbana, Illinois Thursday, August 10, 2017 - 6:30 p.m. Lyle Shields Meeting Room

Brookens Administrative Center, 1776 E. Washington St., Urbana Committee Members: Aaron Esry – Chair Robert

Robert King Brooks Marsh Kyle Patterson

- I. Call to Order
- II. Roll Call
- III. Approval of Agenda/Addenda
- IV. Approval of Minutes A. ELUC Committee meeting – June 8, 2017

Pattsi Petrie – Vice-Chair

Jim Goss

1-3

- V. Public Participation
- VI. Communications

# VII. For Information Only

- A. Anticipated Changes to Residential Electronics Recycling Collection Options
- B. Opening of Online Registration for October Residential Electronics Recycling Collection 4
- C. Champaign County Membership in Mahomet Aquifer Advocacy Alliance (MAAA) and Link to MAAA Website

# VIII. Items to be Approved by ELUC

A. Authorization to Seek Requests for Proposal for Demolition or Enclosure for Property 5
 Located at 504 South Dodson Drive, Urbana pursuant to Enforcement Case
 ZN 12-31/21

# IX. Items to Receive and Place on File by ELUC to Allow for 60 day Review Period

A. Draft Five-Year Update to Champaign County Solid Waste Management Plan (to be distributed)

# X. Items to be Recommended to the County Board

- A. Proposed Change of Street Name for portions of North Lincoln Avenue 6 9
- B. Proposed FY2018 County Planning Contract 10 13
- C. Proposed Minor Amendments to the Champaign County Land Resource Management 14 17 Plan

#### CHAMPAIGN COUNTY BOARD ENVIRONMENT and LAND USE COMMITTEE (ELUC) August 10, 2017 Agenda Page 2

| XI.   | Monthly Report |         |
|-------|----------------|---------|
|       | A. May 2017    | 18 - 30 |
|       | B. June 2017   | 31 - 42 |
| XII.  | Other Business |         |
| XIII. | Chair's Report |         |
|       |                |         |

- XIV. Designation of Items to be Placed on Consent Agenda
- XV. Adjournment



**Champaign County Board** Environment and Land Use Committee (ELUC) County of Champaign, Urbana, Illinois

# **MINUTES – SUBJECT TO REVIEW AND APPROVAL**

DATE: Thursday, June 6, 2017 TIME: 6:30 p.m. PLACE: Lyle Shields Meeting Room **Brookens Administrative Center** 1776 E Washington, Urbana, IL 61802

#### **Committee Members**

| Present                    | Absent       |
|----------------------------|--------------|
| Aaron Esry (Chair)         |              |
| Pattsi Petrie (Vice Chair) |              |
| Jim Goss                   |              |
|                            | Brooks Marsh |
| Robert King                |              |
| Kyle Patterson             |              |

#### **County Staff:** Rick Snider (County Administrator), John Hall (Zoning Administrator), Tammy Asplund (Recording Secretary) None

**Others Present:** 

# MINUTES

# I. Call to Order

Committee Chair Esry called the meeting to order at 6:34 p.m.

#### II. Roll Call

A verbal roll call was taken and a quorum was declared present.

#### III. Approval of Agenda and Addendum

MOTION by Ms. Petrie to approve the agenda as distributed; seconded by Mr. Goss. Upon vote, the **MOTION CARRIED** unanimously.

#### **IV.** Approval of Minutes

A. ELUC Committee meeting – May 4, 2017

MOTION by Ms. Petrie to approve the minutes of the May 4, 2017 ELUC meeting; seconded by Mr. King. Upon vote, the MOTION CARRIED unanimously.

#### V. Public Participation

None

# VI. Communications

None

# VII. For Information Only

- A. Legislative Update
  - i. SB611 (Mahomet Aquifer Protection)
  - *ii.* SB1561 (pollution control counties)
    - Ms. Monte reported there is no impact on the enforcement of Consent Decree provisions.
  - SB1417 (electronic products recycling)
     Ms. Monte reported a few changes including a potential fee from retailers and changes to a population-based convenience standard beginning in 2019. In response to Mr. King's question, Ms. Monte stated there are no additions to materials banned from landfills.

Ms. Monte noted all of these are pending the Governor's signature.

B. Update regarding Land Resource Management Conditions Relevant to the Champaign County Land Resource Management Plan

Ms. Monte stated this annual report serves to inform County Board members of key developments or conditions relevant to land resource and management. The committee discussed signage at the Kickapoo Rail Trail. According to Mr. Hall, the intention is to have signage for each type of user at every intersection.

Mr. Patterson entered the meeting at 6:44 p.m.

C. FY2017 County Planning Contract Status Update

Ms. Monte noted RPC is 44 percent complete (as of May 31, 2017) with the County Planning Contract work plan.

Ms. Petrie read comments provided by two constituents with regard to sections 17-1 and 17-2 of the LRMP.

D. Mahomet Aquifer Advocacy Alliance Annual Summit

Ms. Monte attended the June 1, 2017 event held in Normal, Illinois. She reported it was well attended. Ms. Monte agreed to share three Power Point presentations from the summit with this committee. Mr. Monte commented there are opportunities for an at-large or executive membership with the Alliance.

- E. Illinois environmental Protection Agency (IEPA) Notices
  - *i.* IEPA Construction Permit and Lifetime Operating Permit for Altamont Company Veneer Production Facility located at 116 East Neal Drive in Rantoul
  - *ii.* IEPA Construction Permit and Operating Permit Revision for Illinois NiCast LLC d/b/a Alloy Engineering & Casting Company located at 1700 West Washington Street in Champaign
  - iii. IEPA Public Notice of Proposed Renewal of the clean Air Act Permit Program Permit for Flex-N-Gate Corporation facilities located at 601 Guardian Drive and at 1306 East university Avenue, both in Urbana
  - iv. IEPA Notice of Application for Permit to manage Waste at Former Champaign Municipal Landfill locate at 3616 West Bloomington Road (US Rte. 150), Champaign

Mr. Esry read each notice for the record. There was no additional discussion.

#### VIII. Items to Receive and Place on File by ELUC to Allow for 60 day Review Period

A. Proposed FY2018 Champaign County Contract with Champaign County Regional Planning Commission

Ms. Monte provided a handout with the request for renewal and accompanying changes. Ms. Monte reviewed the proposed changes. Mr. Hall noted the MS4 program is now consuming more than fifty percent of the planning budget.

B. Proposed Minor Amendments to the Champaign County Land Resource Management Plan

Ms. Monte noted there are two minor categories proposed for changes. The committee discussed annexation in 2016.

#### IX. Items to be Approved by ELUC

A. Recreation & Entertainment License: Live bands and DJs, last Call for Alchl, 108 Main Street, Penfield for June 1 – Dec 31, 2017

Ms. Petrie questioned how the Sheriff signed off on this. According to Ms. Petrie, this establishment had many issues when she was Chair. Mr. Hall noted the Sheriff reviews these requests for public safety concerns.

MOTION by Mr. Patterson; seconded by Mr. Goss. Upon vote, the MOTION CARRIED.

#### X. Monthly Report

- A. March 2017
- B. April 2017

Ms. Petrie asked whether anyone has created a projection regarding the growth of extended boundaries to answer at what point in time they will be connected. Ms. Monte responded Champaign Urbana Urbanized Area Transportation Study (CUUATS) has five models and she believes one of them could be used to answer Ms. Petrie's question.

MOTION by Mr. Esry to accept and place on file March and April 2017 Monthly Reports.

#### XI. Other Business

A. July 6, 2017 ELUC Meeting

The committee decided to cancel the July 6, 2017 meeting.

XII. Chair's Report

None

XIII. Designation of Items to be Placed on the Consent Agenda None

#### XIV. Adjournment

MOTION by Mr. Patterson to adjourn; seconded by Mr. King. There being no further business, Mr. Esry adjourned the meeting at 7:40 p.m.

**RESIDENTIAL ELECTRONICS COLLECTION EVENT** Online registration opens: Tues, Sept 5, 2017 @ 8am FOR PARTICIPATING COMMUNITIES\* Residents MUST register at: ecycle.simplybook.me Event date & time: Sat, October 14, 2017; 8am-12pm **IMPORTANT EVENT INFORMATION:** IN CHAMPAIGN COUNTY

2 TV limit: ALL sizes, types, & models of TV's accepted

Event location: Parkland College, 2400 W. Bradley Ave.,

Champaign \*use the duncan road entrance & follow the signs\*

ment, ink & toner cartridges, DVD/VHS players, radios, stereo equipment, remote controls, MP3 players, iPods, satellite receivers, cash registers, credit card readers, typewriters, adding machines, calculators, cell phones & e-readers, projectors, hand-held gaming devices, video game consoles, digital cameras, camcorders, cable & accessories, telephones, telecom equipment, chargers, microwaves, Christmas lights, rechargeable batteries 10-item total limit! Other items accepted include: all computers & accessories, networking equip-

There will be volunteers to help unload your items! Carpooling allowed & encouraged!

Mahomet, Ogden, Rantoul, Royal, Sadorus, Savoy, St. Joseph, Thomasboro, Urbana, & Unincorporated County \*Participating communities include: Bondville, Broadlands, Champaign, Gifford, Homer, Ivesdale, Ludlow,





Champaign County: 217.819.4035

Champaign County Department of PLANNING & ZONING



Brookens Administrative Center 1776 E. Washington Street Urbana, Illinois 61802

(217) 384-3708 zoningdept@co.champaign.il.us www.co.champaign.il.us/zoning

# To: Environment and Land Use Committee

From: John Hall, Director & Zoning Administrator Jamie Hitt, Zoning Officer Jacob Croegaert, Assistant State's Attorney

Date: August 2, 2017

RE: Demolition and removal of dangerous structure and clean-up of garbage and debris at 504 South Dodson Drive, Urbana (Enforcement Case ZN 12-32/21)

#### **Requested Action:**

Authorization to proceed with an Invitation to Bid for demolition and removal of garbage and debris; or alternatively, enclosure of the buildings and removal of exterior garbage and debris at 504 South Dodson, Urbana, subject to a budget amendment

# BACKGROUND

The house on the property at 504 South Dodson Drive, Urbana, was damaged by fire in 2008. The Planning and the Department started receiving complaints about the property in 2010 and began enforcement action in 2012. The house is a dangerous structure, as defined in the Champaign County Public Nuisance Ordinance, and the property is littered with garbage and debris and the property has not been occupied since the 2008 house fire. This enforcement case was referred to the State's Attorney on April 18, 2013. This property was included on the list of dangerous structures that the Committee reviewed on February 5, 2015, meeting and again on March 9, 2017.

On March 23, 2017, the County Board authorized the State's Attorney's Office to seek several Court Orders against the property including a Court Order declaring the property to be abandoned; a Court Approval to remove garbage and debris; and Court Approval to cause the demolition, repair, or enclosure of the house that is a dangerous and unsafe building located on the subject property and to cause the removal of garbage, debris, and other hazardous, noxious or unhealthy substances or materials from the house. The Court Orders have been received and Champaign County expects to receive title to the property on August 21, 2017.

# **AUTHORIZATION REQUESTED**

County removal of garbage and debris is a last resort when the owner cannot or will not clean up the property, as is the case with this abandoned property.

Demolition and clean-up are expected to cost approximately \$16,000. Alternatively, the County Board could simply enclose the dangerous structures for now and clean-up the exterior debris, with demolition and removal to come at a later time. Enclosure and clean-up of the exterior is expected to cost approximately \$4,000. A budget amendment will be necessary either way because the Property Clearance/ Clean up line item (080-077-534.21) has already been committed to other projects.

With the approval of the Committee, an Invitation to Bid will be prepared for demolition and removal of garbage and debris or, alternatively, enclosure of the buildings and removal of exterior garbage and debris on the property. A budget amendment based on results of the Bidding will be sought at the October 10, 2017, COW meeting.

Champaign County Department of PLANNING & ZONING

Brookens Administrative Center 1776 E. Washington Street Urbana, Illinois 61802

(217) 384-3708 zoningdept@co.champaign.il.us www.co.champaign.il.us/zoning

- **TO:** Environment and Land Use Committee
- FROM: John Hall, Zoning Administrator Leanne Brehob-Riley, GIS Director

DATE: August 1, 2017

RE: Proposed Change of Street Name for portions of North Lincoln Avenue

# BACKGROUND

North Lincoln Avenue is being re-aligned between Oaks Road and the new Olympian Drive in Section 32 of Somer Township. Certain portions of the old North Lincoln Avenue will continue to be used but need to be renamed so as not to be confused with the re-aligned North Lincoln Avenue. See the attached map of proposed street names.

# ASSIGNMENT OF STREET NAMES

Champaign County Resolution No. 3158 adopted on 12/17/91 established a system of rural addressing and city address service areas for all of Champaign County. The County Administrator is responsible for administration of Resolution No. 3158. The County Board must approve any change in street name.

Since 12/21/12 the Champaign County GIS Consortium has been responsible for assignment of rural addresses and street names, in consultation with METCAD, emergency service providers, and the Post Office. The Champaign County Department of Planning and Zoning assists by sending notifications for all new addresses.

The subject properties are in the Champaign-Urbana City Addressing Service Area established by Resolution No. 3158 and the assignment of new addresses will be done jointly between the GIS Consortium and the City of Urbana.

The standards for street names are established in *Champaign County Incorporated Area Street Addressing Standards*, Champaign County GIS Consortium, October 2014. The standards for primary street names are found in Section 2.4.1 of the *Addressing Standards* (see attached).

# THE PROPOSED NEW STREET NAMES

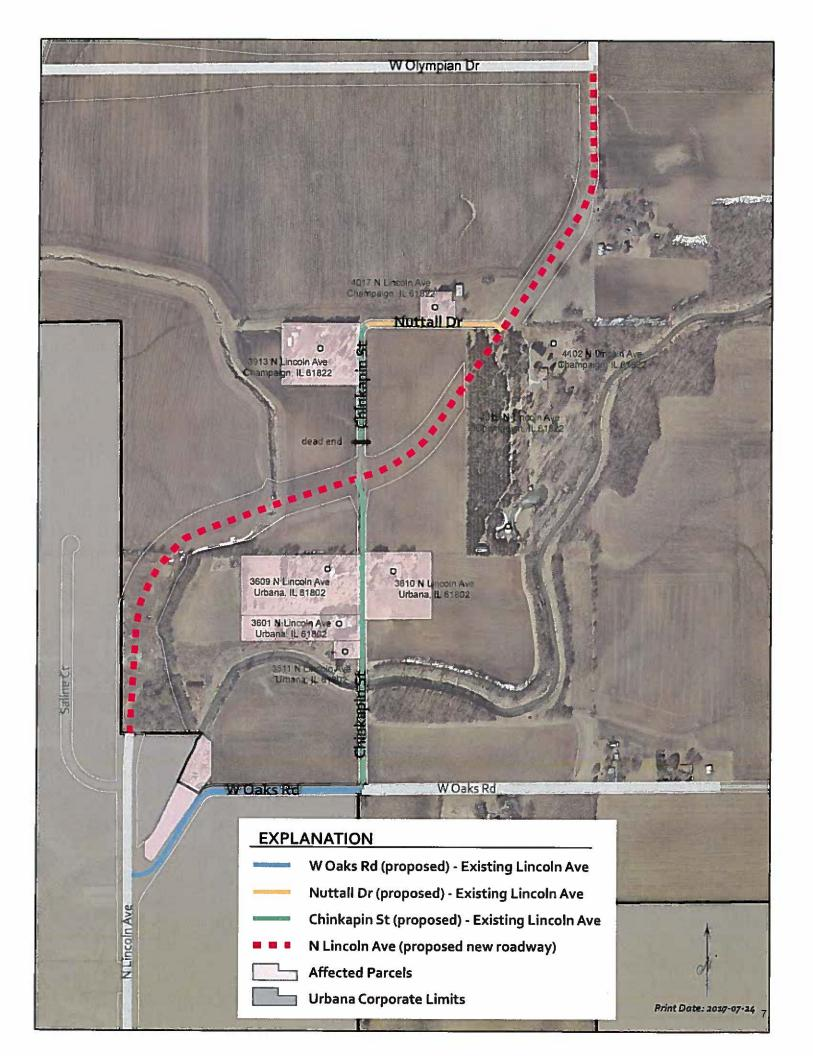
The proposed street names are "Chinkapin Street" for the north-south oriented portions of old North Lincoln Avenue and "Nuttall Drive" for the east-west oriented portion. "Chinkapin" is based on a citation on the *Historical Map of Champaign County*, 1819-1940, by the Champaign County Regional Planning Commission, that refers to a 335 year-old Chinquapin Oak tree in Brownfield Woods. Nuttall is another type of oak that is found in Illinois.

Note that *Addressing Standard* 2.4.1b. requires that a street be given a new name at a 90-degree angle. Thus, the name "Nuttall Drive" is proposed for the east-west oriented portion of existing North Lincoln Avenue and "Chinkapin Street" is proposed for the north-south oriented portion.

Notices of this ELUC meeting and the proposed change of street name have been sent to all affected landowners. The timing of the change in street name will be coordinated with the planned opening of Lincoln Avenue later this fall.

# **ATTACHMENTS**

- A Map illustrating portions of North Lincoln Avenue to be renamed
- B Section 2.4.1 from Champaign County Incorporated Area Street Addressing Standards, Champaign County GIS Consortium, October 2014

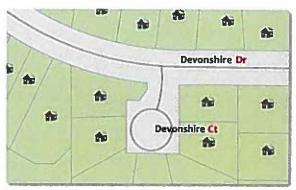


# 2.4.1 Primary Street Name Assignment

All dedicated public roadways shall be assigned a Primary Street Name. The subsequent guidelines shall be followed when assigning new primary street names.

2.4.1a Duplicate Street Names

Primary street names shall not be assigned a duplicate name - all the addressing jurisdictions within Champaign County are to be taken into consideration. The only exception is culde-sacs and courts off a main road. The primary name of the main road may be assigned to a single cul-de-sac or court that is off of the main road with an appropriate change of the street type – for example Natures Lane is the main and Natures Court is off the main (Figure 6).





2.4.1b Street Names on Meandering Streets

Should a street meander or change direction for a length of roadway that requires the assigned address numbers to change grid planes i.e. from the x-axis (baseline) to the y-axis (meridian), the primary street name shall change.

- 2.4.1c Phonetically Similar Street Names Primary street names shall not be assigned a phonetically similar name to an existing primary street name for example Linwood and Lynwood or Steven and Stephen.
- 2.4.1d Compass Direction in Street Name Compass directions shall not be assigned to a primary street name for example East Drive or Northwest Road.
- 2.4.1e Street Type in Street Name Valid United States Postal Service (USPS) street types as listed at Appendix B shall not be assigned to a primary street name for example **Terrace** Drive or **Circle** Lane.
- 2.4.1f Punctuation in Street Name Primary street names shall not contain punctuation for example St. Mary's Road or Bel-Air Court.
- 2.4.1g Proper Names as a Street Name Proper names shall not be used as a primary street name.
- 2.4.1h Subdivision Names as a Street Name A subdivision name shall only be used as a primary street name when a portion of the street is contained within the boundary of the subdivision.
- 2.4.1i Easy to Spell and Pronounce Primary street names shall be easy to spell and/or pronounce. For example names such as Peony, Weimaraner, etc. are discouraged.

- 2.4.1j Compound or Multi-Word Street Names A compound word or multi-word should not be used as a primary street name for example Crestridge or Brook Ridge.
- 2.4.1k Street Name Length Primary street names should not be longer than 20 characters.
- 2.4.1 Use of Themes for Street Names Themes may be used when assigning primary street names in neighborhoods or subdivisions. Themes assist in identifying the general area in which an address exists. Common themes include trees, birds, flowers, etc.

# 2.4.2 Street Type Assignment

A street type shall be assigned to all named streets. Only valid United States Postal Service (USPS) street types found at Appendix B shall be used as a street type. The street types of "Road" and "Street" are reserved for dedicated public roadways and shall not be used for non-dedicated private access ways.

# 2.4.3 Street Name Prefix Direction Assignment

A prefix direction indicates the streets location within the quadrant system and shall only be assigned to a street name if the street straddles the quadrant baseline (E-W line) and/or meridian (N-S line). A prefix direction shall not be assigned to streets that do not straddle the quadrant baseline or meridian. Valid values are restricted to "North", "South", "East" and "West".

# 2.4.4 Street Name Post Direction Assignment

A post direction shall only be used for existing duplicate street names in the same quadrant that branch or split into different roadways. The post direction shall indicate the compass of direction (North, South, East or West) of the branched roadways in relation to each other and shall not indicate its location within the quadrant system (Figure 7). Valid values are restricted to "North", "South", "East" and "West".

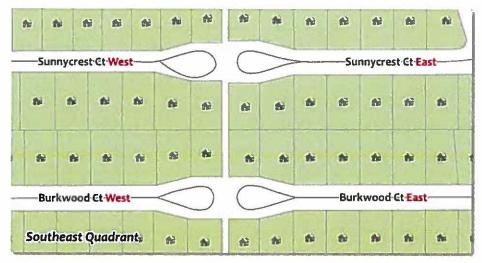


Figure 7. Street Name Post Direction



CHAMPAIGN COUNTY REGIONAL PLANNING COMMISSION

# Memorandum

To: Environment and Land Use Committee

From: Rita Morocoima-Black, RPC Planning and Community Development Director Susan Monte, RPC Planner John Hall, Champaign County Department of Planning & Zoning Director

Date: August 3, 2017

Re: Proposed FY2018 County Planning Contract

Action Request: Recommend County Board Approval

Champaign County has an annually renewable contract with Champaign County Regional Planning Commission for planning and technical services. The adjusted proposed FY2018 County Planning Contract amount of \$85,610 includes an increase of \$12,280, based on a reallocation of funds from a specific County-funded RPC program, provisionally approved by County Administrator Richard Snider.

As shared this June, the amount of the annual County Planning Contract approved by the County Board in recent years has remained static, as follows:

| 2018     | 2017     | 2016     | 2015     | 2014     | 2013     |
|----------|----------|----------|----------|----------|----------|
| \$85,610 | \$73,330 | \$73,330 | \$74,790 | \$73,360 | \$71,922 |
| 16.75%   | 0.00%    | -1.95%   | 1.95%    | 2.00%    | 1.94%    |

#### **County Planning Contract Amounts**

Over the same period, RPC staff costs have modestly increased, with the outcome of fewer RPC staff hours available.

This July, RPC and County staff discussed the potential reallocation of funds from a specific County funded RPC program, to consider that a portion of those funds instead be reallocated to the RPC-County Planning Contract. The reallocated funding under consideration amounts to \$12,280. Based on this potential reallocated funding, the proposed FY2018 County Planning Contract Work Plan has been adjusted to add 165 staff hours to more completely address existing projects including continued work on the Champaign County MS4 Storm Sewer System Map (Phase 2 of 2), and to start on the comprehensive update of the Champaign County Solid Waste Management Plan, a pending LRMP priority item.

1776 E. Washington St, Urbana, IL 61802 P 217.328.3313 F 217.328.2426 TTY 217.384.3862 CCRPC.ORG

PEOPLE. POSSIBILITIES.



## Proposed FY2018 General Work Plan

Attachment A is the proposed FY2018 General Work Plan, adjusted to indicate additional hours proposed to be reallocated to the FY2018 County Planning Contract. The proposed contract for FY2018 includes RPC staff hours to the continued development of the Champaign County MS4 Storm Water Program storm sewer map and for MS4 implementation tasks. RPC planning staff will utilize remaining contract resources to address annual monitoring tasks of the LRMP, facilitate implementation of Champaign County Multi-Jurisdictional Hazard Mitigation Plan actions, coordinate community recycle events and prepare for expected changes to residential electronics collections in 2019, and start the comprehensive update of the Champaign County Waste Management Plan.

#### Proposed FY2018 LRMP Implementation Work Plan

Attachment B contains details with regard to the proposed FY2018 LRMP Implementation Work Plan, adjusted to indicate the hours proposed to be reallocated to the LRMP Implementation Work Plan, a part of the proposed FY2018 County Planning Contract.

#### Next Steps

RPC staff would appreciate your recommendation to the County Board to approve the proposed FY2018 County Planning Contract Work Plan as described above.

#### Attachments

- A Proposed FY2018 General Work Plan
- B Proposed FY2018 LRMP Implementation Work Plan

1776 E. Washington St. Urbana, IL 61802 P 217.328.3313 F 217.328.2426 TTY 217.384.3862 CCRPC.ORG

|   | 45 Planner III hours added for<br>Part 1 Update to Chompaign<br>County Solid Waste<br>Management Plan  |  | 90 Planner III GIS hours added<br>for MS4 map ap programming | 30 Planner III hours added to<br>develop<br>partnerships/agreements for<br>expected transition to 2019<br>residential collection system |  |  | <ul> <li>\$1,500 added technology costs</li> <li>\$1,500 added technology costs</li> <li>to include MiFI (\$60/month)</li> <li>subscription, and portion of</li> <li>ARCMap subscription</li> </ul> | 1        |
|---|--|--|--|---|--|--|---|----------|
| Adjusted Cost                             | \$21,660   | \$6,890  | \$30,590   | \$12,855  | \$6,000  | \$1,680<br>\$79,675  | \$5,93S   | \$85,610 |
| Adjusted Hours FY18                       | 340  | 105  | 520  | 208   | S  | 19   |   |          |
| ontract - FY2018                          | Working with the County Board and staff, annual monitoring LRMP priority<br>Implementation items are identified that CCRPC planners can implement given<br>available time and resources. | Apply for FEMA HMGP, FMA, or PDM grants to implement hazard mitigation<br>actions to benefit unincorporated areas of county (e.g., community safe room).<br>Coordinate annual Hazard Mitigation Planning Team meeting. | Phase 2 of 2 Storm Water System Mapping                      | Countywide recycling collection initiatives and household hazardous waste collection efforts in coordination with local entities.       | Coordinating C-CARTS' operation, maintaining communication with IDOT regarding C-CARTS, and coordinating quarterly meetings of Rural Transit Advisory Group. | PCD Director and Planner III                                 | EXPENSE<br>Typical expenses: media outreach, field ipad, printing finished documents,<br>purchasing research materials, office supplies, yearly subscriptions/<br>memberships, etc.                 | TOTAL    |
| Janning Co                                | LRMP Implementation  | Hazard Mitigation Planning   | ogram Mapping  | Solid Waste/Recycling Events<br>Coordination  | ity Area Rural Transit<br>System Coordination  | Administration (budgeting, work<br>plan, project management) | Non-staff expenses (supplies,<br>services, capital outlay)  |          |
| Proposed County Planning Contract - FY201 | 1 . LRMP In  | 2 Hazard Mitig   | 3 MS4 Storm Water Program Mapping                            | 4 Solid Waste   | 5 Champaign County Area Rural Transit<br>System Coordination   | 6 Administration<br>plan, proj                               | 7 Non-staff exp   |          |

Attachment A

# Attachment B

| Proposed LF  | RMP Priority Items - FY201 | Proposed LRMP Priority Items - FY2018 County Planning Contract   | FY18 HOURS | FY18<br>Amount | FY 18<br>PROPOSED |
|--------------|----------------------------|--|------------|----------------|-------------------|
| Work Plan II | I Priority Item            | LRMP Objective/Priority Item   |            |                |                   |
| 18-1         | various                    | Monitor and pursue potential funding opportunities to achieve provisions of GOPs.  | 19         | \$1,247        | \$1,25 <b>0</b>   |
| 18-6         | 8.1.7; 8.1.8               | Inform ELUC members of Mahomet Aquifer Advocacy Alliance (MA3) ongoing activities. Attend annual MA3<br>annual meeting.  | 24         | \$1,575        | \$1,575           |
| 18-2         | 1.2.1                      | Prepare a report that informs County Board members of trends or new development with regard to land resource management conditions within the County each year.  | 62         | \$1,929        | \$1,930           |
| 18-3         | 13.1                       | Based on the annually prepared report of trends and new developments, provide a recommendation to ELUC regarding minor LRMP map changes each year. Provide public notice of LRMP changes and invite public input regarding proposed changes.   | 24         | \$1,575        | \$1,575           |
| 18-4         | 1.1.2                      | Review municipal limits and contiguous urban growth area boundaries with municipal representatives on a<br>regular basis in order to update LRMP Future Land Use Map and Land Management Area Map boundaries.<br>Complete review and revisions to LRMP maps in time for preparation of the annual report to be provided to the<br>County Board each January. | 24         | \$1,575        | \$1,575           |
| 18-5         | 7.2.4b                     | Participate in the Greenways and Trails Committee coordinated by CCRPC. In coordination with park districts/county forest preserve district, plan area paths and trail connections for the County.   |            | \$1,247        | \$1,250           |
| 18-6         | 8.4.5a                     | Complete required annual update reports revisions for the Phase II National Pollutant Discharge Elimination<br>System (NPDES) Storm Water Management Program.  | 24         | \$1,575        | \$1,575           |
| 18-7         | 8.4.5b                     | Administer provisions of updated Phase II NPDES Storm Water Management Program   | 132        | \$7,985        | \$7,990           |
| 18-8         | 6.4                        | Complete first phase of comprehensive update of the Champaign County Waste Management Plan to address the re-use, recycling, and safe disposal of wastes.  | 45         | \$2,952        | \$2,955           |
|              |                            |  |            |                |                   |

\$21,675 \$21,658 340

TOTAL



CHAMPAIGN COUNTY REGIONAL PLANNING COMMISSION

# Memorandum

To: Environment and Land Use Committee

From: Susan Monte, RPC Planner

John Hall, Champaign County Planning & Zoning Director

Date: August 02, 2017

Re: Proposed Minor Amendments to the Champaign County Land Resource Management Plan

Action Request: Recommend County Board Approval

# Background

This request is to propose minor amendments to the Land Resource Management Plan (LRMP) as provided in Work Plan ID 17-4 of the FY17 County Planning Contract.

Work Plan ID 17-3 addresses LRMP Priority Item 1.3.1:

Based on the annually prepared report of trends and new developments, provide a recommendation to ELUC regarding minor LRMP map changes each year. Provide public notice of LRMP changes and invite public input regarding proposed changes.

Work Plan ID 17-4 addresses LRMP Priority Item 2.1.1:

Review municipal limits and contiguous urban growth area boundaries with municipal representatives on a regular basis in order to update LRMP Future Land Use Map and Land Management Area Map boundaries.

# Proposed Minor Amendments to LRMP Volume 1 Existing Conditions and Trends Report

A minor amendment is proposed to LRMP Volume 1, Chapter 10: Natural Resources, Water Quality Section to include the following content about the Champaign County MS4 Storm Water Management Program:

# "Champaign County Municipal Separate Storm Sewer System (MS4) Storm Water Management Program

Champaign County was identified as a small Municipal Separate Storm Sewer System (MS4) in March 2003 as part of the expanded Phase II of the National Pollutant Discharge Elimination System (NPDES) Storm Water Program. Mandated by Congress under the Clean Water Act, the NPDES Storm Water Program is a comprehensive two-phased national program for addressing the nonagricultural sources of storm water discharges that adversely affect the quality of our nation's waters. The Clean Water Act prohibits anybody from discharging pollutants through a point source into a water or the United States unless they have an NPDES permit. A point source is any discernible,

1776 E. Washington St. Urbana, IL 61802 P 217.328.3313 F 217.328.2426 TTY 217.384.3862 CCRPC.ORG



CHAMPAIGN COUNTY REGIONAL PLANNING COMMISSION

confined and discrete conveyance, such as a pipe, ditch, channel, or container. Phase II required small MS4s in urbanized areas to obtain NPDES permits and implement six minimum control measures by using selected best management practices (BMPs). Urbanized areas are delineated by the Census Bureau and are defined as a central place or places and the adjacent densely settled surrounding area, that together have a residential population of at least 50,000 people and an overall population density of at least 500 people per square mile. Only about 10 square miles (about one percent) of the approximately 1,000 square miles that make up Champaign County are included in the urbanized area (see the attached map). Champaign County is not a municipality but the regulatory definition of MS4 also includes any County owned roads with a drainage system. County Highway roadside ditches are currently the only point source discharges in the urbanized area maintained by Champaign County.

Champaign County must maintain compliance with the MS4 requirements of the NPDES Storm Water Program. MS4 compliance requires that an updated Notice of Intent (NOI) be on file with the Illinois Environmental Protection Agency (IEPA) at all times. The NOI must explain which best management practices Champaign County will use to implement the six required minimum control measures. The six required minimum control measures are the following:

- Public Education and Outreach. Selected BMPs should educate the public on the various ways to reduce storm water pollution.
- Public Participation and Involvement. Selected BMPs should involve the public in developing, implementing, and reviewing MS4 best management practices.
- Illicit Discharge Detection and Elimination. Selected BMPs should identify improper discharges, spills to drainage systems, and include enforcement mechanisms.
- Construction Site Runoff Control. Selected BMPs should enable construction site operators (builders and MS4s) to manage storm water runoff to reduce pollution.
- Post Construction Runoff Control. Selected BMPs should enable property owners (developers and MS4s) to manage storm water runoff to reduce pollution from a site after construction activities have ended.
- Pollution Prevention and Good Housekeeping. Selected BMPs should enable the MS4 entity to minimize pollution from its own property and facilities by reducing pollution from streets, parking lots, open spaces and storage and vehicle maintenance areas and is discharged into local waterways or that results poor maintenance of storm sewer systems.


Champaign County has worked in cooperation with the other MS4s in the Champaign County Urbanized Area to share costs and expertise and common efforts to develop a regional consistency towards fulfilling the NPDES Phase II MS4 requirements.

Champaign County continues to strive to develop a plan suited to the MS4 requirements but also tailored to the abilities of an Illinois county."

1776 E. Washington St. Urbana, IL 61802 P 217.328.3313 F 217.328.2426 TTY 217.384.3862 CCRPC.ORG



Figure 10-8. Champaign County MS4 Jurisdiction



1776 E. Washington St. Urbana, IL 61802 P 217.328.3313 F 217.328.2426 TTY 217.384.3862 CCRPC.ORG



CHAMPAIGN COUNTY REGIONAL PLANNING COMMISSION

The proposed content to be added is intended to immediately follow the Water Quality section in the LRMP Volume 1: Existing Conditions, with the Tables following in this section to be subsequently renumbered accordingly.

#### Proposed Minor Amendments to LRMP Volume 2 Land Use Management Areas Map

The proposed minor amendment to the LRMP Land Use Management Areas Map is an update to both municipal boundaries and corresponding 1-1/2 extraterritorial jurisdiction (ETJ) boundaries based on most current CCGIS Consortium GIS data. The corporate limit and ETJ boundaries on the LRMP Land Use Management Areas map are typically updated on an annual basis. A copy of the proposed updated LRMP Land Use Management Areas Map will be provided on the LRMP website and available prior to the August 10, 2017 ELUC meeting.

1776 E. Washington St, Urbana, IL 61802 P 217.328.3313 F 217.328.2426 TTY 217.384.3862 CCRPC.ORG

# **MONTHLY REPORT for MAY 2017<sup>1</sup>**

# Champaign County Department of PLANNING & ZONING

Brookens Administrative Center 1776 E. Washington Street Urbana, Illinois 61802

(217) 384-3708 zoningdept@co.champaign.il.us www.co.champaign.il.us/zoning

# **Zoning Cases**

The distribution of cases filed, completed, and pending is detailed in Table 1. Three zoning cases were filed in May and six cases were filed in May 2016. The average number of cases filed in May in the preceding five years was 3.0.

Two Zoning Board of Appeals (ZBA) meetings were held in May and two cases were completed. Two ZBA meetings were held in May 2016 and two cases were completed. The average number of cases completed in May in the preceding five years was 1.8.

By the end of May there were 17 cases pending. By the end of May 2016 there were 24 cases pending.

| Type of Case                        |  | ay 2017<br>A meeting | May 2016<br>2 ZBA meetings |                    |  |  |  |
|-------------------------------------|--|----------------------|----------------------------|--------------------|--|--|--|
|                                     | Cases<br>Filed   | Cases<br>Completed   | Cases<br>Filed             | Cases<br>Completed |  |  |  |
| Variance                            | 1  | 1                    | 3                          | 2                  |  |  |  |
| SFHA Variance                       | 0  | 0                    | 0                          | 0                  |  |  |  |
| Special Use                         | 0  | 1                    | 9                          | 0                  |  |  |  |
| Map Amendment                       | 0  | 0                    | 2                          | 0                  |  |  |  |
| Text Amendment                      | 0  | 0                    | 0                          | 0                  |  |  |  |
| Change of Non-conforming Use        | 0  | 0                    | 0                          | 0                  |  |  |  |
| Administrative Variance             | 2  | 0                    | 0                          | 0                  |  |  |  |
| Interpretation / Appeal             | 0  | 0                    | 0                          | 0                  |  |  |  |
| TOTALS                              | 3  | 2                    | 6                          | 2                  |  |  |  |
| Total cases filed (fiscal year)     | 13 cases   |                      | 22 cases                   |                    |  |  |  |
| Total cases completed (fiscal year) | 10 cases   |                      | 11 cases                   |                    |  |  |  |
| Case pending*                       | 17   | / cases              | 24 cases                   |                    |  |  |  |
| * Cases pending includes all cases  | * Cases pending includes all cases continued and new cases filed |                      |                            |                    |  |  |  |

# Table 1. Zoning Case Activity in May 2017 & May 2016

<sup>1</sup> Note that approved absences, sick days, and one part-time temporary employee resulted in an average staffing level of 95% or the equivalent of 4.8 full time staff members (of the 5 authorized) present on average for each of the 22 work days in May.

# **Subdivisions**

No County subdivision application was received in May. No municipal subdivision plats were reviewed for compliance with County zoning in May.

# **Zoning Use Permits**

A detailed breakdown of permitting activity appears in Table 2. A list of all Zoning Use Permits issued for the month is at Appendix A. Permitting activity in May can be summarized as follows:

- 22 permits for 20 structures were approved in May compared to 20 permits for 17 structures in May 2016. The five-year average for permits in May in the preceding five years was 22.6.
- 29 months out of the last 60 months have equaled or exceeded the five-year average for number of permits (including March 2017, February 2017, January 2017, November 2016, August 2016, June 2016, May 2016, April 2016, March 2016, February 2016, December 2015, October 2015, July 2015, June 2015, January 2015, December 2014, October 2014, August 2014, July 2014, June 2014, May 2014, March 2014, November 2013, August 2013, July 2013, June 2013, December 2012, October 2012, and September 2012).
- 7.1 days was the average turnaround (review) time for complete initial residential permit applications in May.
- \$2,104,960 was the reported value for the permits in May compared to a total of \$2,223,100 in May 2016. The five-year average reported value for authorized construction in May was \$2,263,171.
- 31 months in the last 60 months have equaled or exceeded the five-year average for reported value of construction (including April 2017, March 2017, November 2016, October 2016, September 2016, August 2016, May 2016, April 2016, March 2016, February 2016, January 2016, September 2015, July 2015, June 2015, December 2014, October 2014, June 2014, May 2014, March 2014, February 2014, November 2013, September 2013, July 2013, June 2013, March 2013, January 2013, November 2012, August 2012, September 2012, and June 2012).
- \$5,349 in fees were collected in May compared to a total of \$1,263 in May 2016. The five-year average for fees collected in May was \$4,407.
- 30 months in the last 60 months have equaled or exceeded the five-year average for collected permit fees (including May 2017, March 2017, January 2017, November 2016, October 2016, August 2016, April 2016, March 2016, February 2016, January 2016, December 2015, October 2015, September 2015, July 2015, January 2015, December 2014, November 2014, October 2014, August 2014, July 2014, June 2014, May 2014, March 2014, February 2014, August 2013, July 2013, February 2013, January 2013, October 2012, and September 2012).

| Planning & | <b>Zoning Monthly</b> | Report |
|------------|-----------------------|--------|
|            | MAY 2017              |        |

| Table 2. Zoning Use Perm  |       | URRENT M  |             | FIS   | CAL YEAR  | TO DATE      |
|---|-------|-----------|-------------|-------|-----------|--------------|
| PERMITS   | #     | Total Fee | \$ Value    | #     | Total Fee | \$ Value     |
| AGRICULTURAL:<br>Residential  | 3     | 0         | 526,820     | 3     | 0         | 526,820      |
| Other   | 1     | 0         | 50,000      | 11    | 0         | 1,060,461    |
| SINGLE FAMILY Resid.:<br>New - Site Built                               | 4     | 2,052     | 862,000     | 10    | 7,308     | 3,093,175    |
| Manufactured  | 1     | 0         | 183,840     | 2     | 177       | 198,840      |
| Additions   | 2     | 1,091     | 83,000      | 11    | 2,604     | 455,961      |
| Accessory to Resid.   | 6     | 1,046     | 148,300     | 20    | 5,702     | 775,869      |
| TWO-FAMILY Residential  |       |           |             |       |           |              |
| Average turn-around<br>approval time for the<br>above permit categories |       |           | 7.1 days    |       |           |              |
| MULTI - FAMILY<br>Residential   |       |           |             |       |           |              |
| HOME OCCUPATION:<br>Rural   |       |           |             |       |           |              |
| Neighborhood  | 1     | 0         | 0           | 5     | 0         | 0            |
| COMMERCIAL: New<br>Other  |       |           |             |       |           |              |
| INDUSTRIAL: New   |       |           |             |       |           |              |
| Other   |       |           |             | 2     | 3,290     | 2,465,000    |
| OTHER USES: New<br>Other  | 1     | 562       | 50,000      | 3     | 562       | 2,850,000    |
| SIGNS   | 1     | 230       | 25,000      | 2     | 230       | 26,460       |
| TOWERS (Incl. Acc. Bldg.)   | 1     | 270       | 175,000     | 2     | 600       | 196,000      |
| OTHER PERMITS   | 1     | 98        | 1,000       | 10    | 688       | 40,200       |
| TOTAL APPROVED  | 22/20 | \$5,349   | \$2,104,960 | 81/66 | \$21,161  | \$11,688,786 |

# Table 2. Zoning Use Permits Approved in May 2017

\*22 permits were issued for 20 structures in May 2017; 21 permits require inspection and Compl. Certif.
§ 81 permits have been issued for 66 structures since 1/1/17

**NOTE:** Home occupations and Other permits (change of use, temporary use) total 15 since 1/1/17, (this number is not included in the total number of structures).

There were 19 Zoning Use Permit Apps. received in May 2017 and 9 were approved.

12 Zoning Use Permit App. approved in May 2017 had been received in prior months.

- There were also 8 lot split inquiries and 225 other zoning inquiries in May.
- 5 new rural address were issued in May
- Minutes for two ZBA meetings were transcribed in May.
- Zoning review was performed on 12 annual renewals of Liquor Licenses in May and one R&E License

# **Conversion of Best Prime Farmland**

Table 3 summarizes conversion of Best Prime Farmland as a result of any County zoning approval so far in 2017.

# Table 3. Best Prime Farmland Conversion in 2017

|   | May 2017               | 2017 to date |
|---|------------------------|--------------|
| <b>Zoning Cases.</b> Approved by the ZBA, a Zoning Case may authorize a new principal use on Best Prime Farmland that was previously used for agriculture.  | 0.0 acres <sup>3</sup> | 2.00 acres   |
| Subdivision Plat Approvals. Approved by the<br>County Board outside of ETJ areas, a subdivision<br>approval may authorize the creation of new Best<br>Prime Farmland lots smaller than 35 acres:<br>Outside of Municipal ETJ areas <sup>1</sup>   | 0.0 acre               | 0.0 acre     |
| Within Municipal ETJ areas <sup>2</sup>   | 0.0 acre               | 0.0 acre     |
| <b>Zoning Use Permits.</b> Approved by the Zoning Administrator, a Permit may authorize a new non-agriculture use on a lot that did not previously exist or was not previously authorized in either a zoning case or a subdivision plat approval. | 0.0 acres              | 0.0 acres    |
| Agricultural Courtesy Permits   | 6.6 acre               | 6.6 acres    |
| TOTAL   | 6.6 acres              | 8.6 acres    |
| NOTES<br>1. Plat approvals by the County Board.<br>2. Municipal plat approvals.   | ,                      |              |

# **Zoning Compliance Inspections**

- Six zoning compliance inspections were made in May.
- Five zoning compliance certificates were issued in May. The 2017 budget anticipated a total of 275 compliance inspections and certificates for an average of 5.3 certificates per week. However, compliance inspections are typically done by temporary staffing and all temporary staffing continues to be needed to prepare the MS4 Storm Sewer System Map. Temporary staffing will resume compliance inspections after the MS4 Storm Sewer System Map has been completed.

# Zoning and Nuisance Enforcement

Table 4 contains the detailed breakdown of enforcement activity for May 2017 and can be summarized as follows:

- 3 new complaints were received in May compared to 4 complaints that were received in May 2016. 3 complaints were referred to other agencies in May and none were referred to other agencies in May 2016.
- 37 enforcement inspections were conducted in May compared to 14 inspections in May 2016. 2 of the May 2017 inspections were for new complaints.
- No contacts were made prior to written notification in May and three were made in May 2016.
- 37 initial investigation inquiries were made in May for an average of 8.2 per week in May. The 2017 budget anticipates an average of 9.6 initial investigation inquiries per week.
- One First Notice and 2 Final Notices were issued in May and in May 2016 there was no First Notice and no Final Notice issued. The 2017 budget anticipated a total of 39 First Notices for 2017.
- One case was referred to the State's Attorney in May and no case was referred in May 2016. The 2017 budget anticipated a total of 2 cases to be forwarded to the State's Attorney's Office in 2017.
- One case was resolved in May and no case was resolved in May 2016. The 2017 budget anticipated a total of 70 resolved cases in 2017.
- 345 cases remain open at the end of May compared to 325 open cases at the end of May 2016.
- In addition to the activities summarized in Table 4, other activities of Enforcement staff in May included the following:
  - 1. Answering phones and helping customers when needed due to unavailability or absence of Zoning Technicians.
  - 2. Coordinated with land owners, complainants, and the State's Attorney's Office regarding enforcement cases that have been referred to the State's Attorney's. Office and particularly those cases that involve dangerous structures.
  - 3. Continued coordinating with the Attorney General's Office regarding the clean-up of the Pleasant Plains Manufactured Home Park including one inspection.
  - 4. Contacted the City of Champaign to verify zoning on County owned property at 2603 Campbell Drive and replied to inquiries regarding sale of the property.
  - 5. Followed up on complaints regarding honey bees.
  - 6. Reviewed Senior Planner's Final Notice to a property owner in Section 5 of Champaign Township.
  - 7. Researched Ordinance requirements for establishment of a proposed new use at 3801 North Cunningham Avenue.

# APPENDIX

- A Zoning Use Permit Activity In May 2017
- B Active Land Disturbance Erosion Control Permits In The Champaign County MS4 Jurisdictional Area
- C Zoning Compliance Certificates Issued in May 2017

|  |                            | -                   | _                      | 7.                                       | 1           | 1                                | 1                       | q — — — —               | -                                |                             |                         |   |   |
|--|----------------------------|---------------------|------------------------|--|-------------|----------------------------------|-------------------------|-------------------------|----------------------------------|-----------------------------|-------------------------|---|---|
|  | <b>TOTALS</b> <sup>1</sup> | FY2017              | 27                     | m  | 1485        | ъ                                | 9                       | ъ                       | 2                                | 57                          | 3458                    |   | inspected, notice given, and violation is gone, or inspection has occurred and no violation has |
|  | Dec.                       | 2017                |                        |  |             |                                  |                         |                         |                                  |                             |                         |   | id no vio   |
|  | Nov.                       | 2017                | Υ.                     |  |             |                                  |                         |                         |                                  |                             |                         |   | ırred an  |
|  | Oct.                       | 2017                |                        |  |             |                                  |                         |                         |                                  |                             |                         |   | has occi  |
|  | Sep.                       | 2017                |                        |  |             |                                  |                         |                         |                                  |                             |                         |   | pection   |
|  | Aug.                       | 2017                |                        |  |             |                                  |                         |                         |                                  |                             |                         |   | e, or insl  |
|  | July                       | 2017                |                        |  |             |                                  |                         |                         |                                  |                             |                         |   | n is gone   |
|  | June                       | 2017                |                        |  |             |                                  |                         |                         |                                  |                             |                         |   | violatior   |
|  | May                        | 2017                | £                      | £  | 374         | 0                                | <del>, .</del>          | 2                       |                                  | 16                          | 345                     |   | en, and v   |
|  | April                      | 2017                | 2                      | 0  | 11          | 2                                | 0                       | 0                       | 0                                | 1                           | 343                     |   | tice give   |
| y 2017   | March                      | 2017                | 2                      | 0  | 26          | 3                                | 2                       | 2                       | 1                                | 2                           | 337                     |   | pected, no  |
| ing Ma   | Feb.                       | 2017                | m                      | 0  | 12          | -                                | 1                       | 0                       | 0                                | 0                           | 332                     | years.  |   |
| ity Duri                                       | Jan.                       | 2017                | 7                      | 0  | 62          | 0                                | 2                       | 1                       | 0                                | 1                           | 329                     | revious   | t have b  |
| ment Activi                                    | FY2016                     | TOTALS <sup>1</sup> | 60                     | 7  | 400         | 12                               | 22                      | 1                       | 0                                | 50                          | 323                     | ases from pi  | are cases tha   |
| I able 4. Enforcement Activity During May 2017 |                            |                     | Complaints<br>Received | Initial Complaints<br>Referred to Others | Inspections | Phone Contact<br>Prior to Notice | First Notices<br>Issued | Final Notices<br>Issued | Referrals to State's<br>Attorney | Cases Resolved <sup>2</sup> | Open Cases <sup>3</sup> | Notes<br>1. Total includes cases from previous year | 2. Resolved cases are cases that have been  |
|  |                            | -                   |                        |  |             |                                  |                         |                         |                                  |                             |                         |   |   |

Table 4. Enforcement Activity During May 2017

- been found to occur on the property.
- Open Cases are unresolved cases and includes any case referred to the State's Attorney or new complaints not yet investigated. en i
- 2 inspections of the 37 performed were for the 3 complaints received in May, 2017. 4.
- 29 inspections of the 148 inspections performed in 2017 were for complaints received in 2017. ഹ
- 6. None of the resolved cases for May, 2017, were received in May, 2017.
- 3 of the cases resolved in FY 2017 were for complaints that were also received in FY 2017. 7.
- Total open cases include 23 cases that have been referred to the State's Attorney, some of which were referred as early as 2001. α

| Permit<br>Number | Zoning District;<br>Property Description;<br>Address; PIN  | Owner<br>Name        | Date Applied,<br>Date Approved | Project<br>(Related Zoning Case)  |
|------------------|--|----------------------|--------------------------------|---|
| 67-17-02         | Lot 2 of the Barnhart First<br>Subdivision, Section 4, Philo   | Abigail Frank        | 03/08/17<br>05/12/17           | Change the Use to<br>establish a Private Indoor   |
| AG-2             | Township; 1401 E. Old<br>Church Road, Urbana, IL<br>PIN: 19-27-04-100-009,<br>008, 007, 011  |                      |                                | Recreational<br>Development and an<br>Outdoor Commercial<br>Recreational Enterprise,<br>Bluestem Hall, and to<br>construct additions to an<br>existing detached shed. |
| 107-17-01        | A tract of land located in the   | Kevin Coey           | 04/17/17                       | CASE: 859-S-16  |
| AG-2             | E $\frac{1}{2}$ of the NE $\frac{1}{4}$ of Section<br>2, Urbana Township; 2021   | Kevin Coey           | 05/01/17                       | Change the Use of an<br>existing agriculture<br>storage shed to a single  |
|                  | N. Cottonwood Road,<br>Urbana, Illinois<br>PIN: 30-21-02-277-007   |                      |                                | family home   |
| 108-17-01        | Lot 2 of M. Castle's   | Nolan Smith          | 04/18/17                       | Construct a detached  |
| CR               | Subdivision, Section 34, St.<br>Joseph Township; 1285<br>County Road 2125E, St.<br>Joseph, Illinois<br>PIN: 28-22-34-101-004                                     |                      | 05/01/17                       | storage shed  |
| 114-17-01        | A tract of land being a Part<br>of the North 24.12 Rods of   | Jason and            | 04/24/17                       | Construct a single family   |
| AG-2             | the W ½ of the W ½ of the<br>NE ¼ of Section 24, St.<br>Joseph Township; 2351<br>County Road 1500N, St.<br>Joseph, Illinois<br>PIN: Part of 28-22-24-200-<br>001 | Meagan<br>Smith      | 05/01/17                       | home with attached garage   |
| 114-17-02        | A 3.2 acre tract of land located in the W ½ of the E   | Brian and<br>Kristin | 04/24/17<br>05/01/17           | Place a manufactured<br>home with attached  |
| AG-1             | <sup>1</sup> / <sub>2</sub> of the SW <sup>1</sup> / <sub>4</sub> of Section<br>25, Sidney Township; 2329<br>County Road 750N, Homer,                            | Biddle               |                                | garage on the subject property  |
|                  | Illinois<br>PIN: 24-28-25-300-013  |                      |                                | (existing home destroyed by a tornado)  |
|                  | visturbance Erosion Control P<br>ed and reviewed, however, no  |                      |                                |   |

# APPENDIX A. ZONING USE PERMIT ACTIVITY IN MAY 2017

| Permit<br>Number | Zoning District;<br>Property Description;<br>Address; PIN          | Owner<br>Name | Date Applied,<br>Date Approved | Project<br>(Related Zoning Case) |
|------------------|--|---------------|--------------------------------|----------------------------------|
| 115-17-01        | Lots 5, 6 & 7, Block 3 of  | Dannie        | 04/25/17                       | Place a detached storage         |
|                  | Commissioner's Addition to   | Lauderdale    | 05/05/17                       | shed on the subject              |
| R-2              | Seymour, Section 17, Scott   |               |                                | property                         |
|                  | Township; 309 W. South   |               |                                |                                  |
|                  | Street, Seymour, Illinois  |               |                                |                                  |
|                  | PIN: 23-19-17-426-008  |               |                                |                                  |
| 115-17-02        | A leased portion of a tract of                                     | PI Tower      | 04/25/17                       | Erect a cellular                 |
|                  | land located in the E <sup>1</sup> / <sub>2</sub> of the           | Development,  | 05/05/17                       | communication tower              |
| R-1              | NE ¼ of the NW ¼ of  | LLC           |                                | with a height of 152 feet        |
|                  | Section 25, Tolono   |               |                                | (includes lightning rod)         |
|                  | Township; 1137 County  |               |                                |                                  |
|                  | Road 800N, Tolono, Illinois  |               |                                |                                  |
|                  | PIN: Part of 29-26-25-126-   |               |                                |                                  |
| 116-17-01        | 001  | Latar Dashara | 04/26/17                       |                                  |
| 110-17-01        | Lot 1 of Rolling Acres 6 <sup>th</sup><br>Subdivision, Section 34, | John Barham   | 04/26/17<br>05/11/17           | Construct a detached             |
| R-1              | Champaign Township; 2809   |               | 03/11/17                       | garage                           |
| K-1              | Curtis Road, Champaign, IL   |               |                                |                                  |
|                  | PIN: 03-20-34-101-024  |               |                                |                                  |
| 116-17-02        | Lot 4 of the Seventh Day   | Matt Melvin   | 04/26/17                       | Construct a garage               |
| 110 17 02        | Adventist Subdivision,   | Whate Wielvin | 05/11/17                       | addition to an existing          |
| AG-2             | Section 8, Champaign   |               | 00/11/1/                       | single family home               |
|                  | Township; 806 N. Rising  |               |                                |                                  |
|                  | Road, Champaign, Illinois  |               |                                |                                  |
|                  | PIN: 03-20-08-101-008  |               |                                |                                  |
| 116-17-03        | Parcel 1 and Parcel 2 of an  | Anthony       | 04/26/17                       | Construct a single family        |
|                  | unrecorded survey dated  | Mills         | 05/11/17                       | home with attached               |
| AG-1             | June 10, 1992 of the NE 1/4  |               |                                | garage                           |
|                  | of Section 30, Mahomet   |               |                                |                                  |
|                  | Township also known as   |               |                                |                                  |
|                  | Tract 2 and Tract 4 of a   |               |                                |                                  |
|                  | recorded Plat of Survey  |               |                                |                                  |
|                  | dated April 15, 1993 of Part                                       |               |                                |                                  |
|                  | of the NE 1/4 of Section 30,                                       |               |                                |                                  |
|                  | Mahomet Township; 73   |               |                                |                                  |
|                  | County Road 2000N,   |               |                                |                                  |
|                  | Mahomet, Illinois  |               |                                |                                  |
|                  | PIN: 15-13-30-200-007  |               |                                |                                  |

# APPENDIX A ZONING USE PERMIT ACTIVITY IN MAY 2017

\*received and reviewed, however, not approved during reporting month

| Permit<br>Number | Zoning District;<br>Property Description;<br>Address; PIN | Owner<br>Name         | Date Applied,<br>Date Approved | Project<br>(Related Zoning Case) |
|------------------|---|-----------------------|--------------------------------|----------------------------------|
| 116-17-04        | Lot 8 of Westbrook Estates,                               | William F.            | 04/26/17                       | Construct a detached             |
|                  | Section 8, Mahomet  | Bailey                | 05/11/17                       | garage and to authorize          |
| AG-2             | Township; 801 N.  |                       |                                | the previously                   |
|                  | Westbrook Drive, Mahomet,                                 |                       |                                | constructed sunroom              |
|                  | Illinois  |                       |                                | addition to the existing         |
|                  | PIN: 15-13-08-101-008                                     |                       |                                | single family home               |
| 116-17-05        | A 10 acre tract of land in the                            | Jake Myers            | 04/26/17                       | Construct a single family        |
| 1000000 - 010    | SW ¼ of Section 4, Sidney                                 |                       | 05/11/17                       | home with attached               |
| AG-1             | Township; 2042 County                                     |                       |                                | garage                           |
|                  | Road 1100N, Sidney, Illinois                              |                       |                                | 51.<br>                          |
|                  | PIN: 24-28-04-300-002                                     |                       |                                |                                  |
| 121-17-01        | A tract of land located in Part                           | Quality Med           | 05/01/17                       | Change the Use to                |
| D 4              | of the NE ¼ of the SE ¼ of                                | Transport,            | 05/12/17                       | establish a Temporary            |
| B-4              | the NE <sup>1</sup> / <sub>4</sub> of Section 33,         | owner/                |                                | Fireworks Sales Stand,           |
|                  | Somer Township; 3515 N.<br>Cunningham Avenue,             | Benjamin<br>McCurley, |                                | 06/17/17-07/05/17                |
|                  | Urbana, Illinois  | lessee                |                                |                                  |
|                  | PIN: 25-15-33-276-007                                     | lessee                |                                |                                  |
| 121-17-02        | A 10.31 acre tract of land                                | Mark and              | 05/01/17                       | Change the Use from a            |
| 121 11 02        | located in the E $\frac{1}{2}$ of the SW                  | Catherine             | 05/12/17                       | caretaker's dwelling to a        |
| CR               | <sup>1</sup> / <sub>4</sub> of Fractional Section 31,     | Roland                |                                | single family dwelling,          |
|                  | South Homer Township;                                     |                       |                                | construct an addition to         |
|                  | 2451 County Road 1225N,                                   |                       |                                | an existing single family        |
|                  | St. Joseph, Illinois                                      |                       |                                | home and install an in-          |
| 1.12             | PIN: 26-23-31-400-025                                     |                       |                                | ground swimming pool             |
| 122-17-01        | A 3.03 acre tract of land                                 | Janie Frye            | 05/02/17                       | Construct a detached             |
|                  | located in the W 1/2 of the                               | and Vern              | 05/18/17                       | garage                           |
| CR               | SW ¼ of Section 16,                                       | Кпарр                 |                                | Vera doubd                       |
|                  | Crittenden Township; 1408                                 |                       |                                |                                  |
|                  | County Road 300N, Tolono,                                 |                       |                                |                                  |
|                  | Illinois  |                       |                                |                                  |
|                  | PIN: 08-33-16-300-004                                     |                       |                                |                                  |
| 122-17-02        | A tract of land located in the                            | Kurt Sommer           | 05/02/17                       | Construct a single family        |
| 101              | $E^{\frac{1}{2}}$ of the SE $\frac{1}{4}$ of Section      |                       | 05/12/17                       | home with attached               |
| AG-1             | 8, East Bend Township; 773                                |                       |                                | garage                           |
|                  | County Road 3450N,<br>Foosland, Illinois                  |                       |                                |                                  |
|                  | PIN: 10-02-08-400-004                                     | 14                    |                                |                                  |
| I and D          |   | ermit also recu       | irad                           |                                  |
|                  | isturbance Erosion Control P                              | ernin also requ       | licu                           |                                  |

# APPENDIX A. ZONING USE PERMIT ACTIVITY IN MAY 2017

| Number                                 | Zoning District;<br>Property Description;<br>Address; PIN   | Owner<br>Name   | Date Applied,<br>Date Approved | Project<br>(Related Zoning Case)  |
|--|---|---|--------------------------------|---|
| 123-17-01<br>AG-1                      | A tract of land located in the<br>NE Corner of the S ½ of the<br>NE ¼ of Section 21, Hensley<br>Township; 5111 N. Duncan<br>Road, Champaign, Illinois   | Lyle Brock  | 05/03/17<br>05/12/17           | Construct a detached<br>storage shed for<br>agriculture equipment                                 |
| 105 17 01                              | PIN: 12-14-21-200-003   |   | 05/05/15                       |   |
| 125-17-01<br>B-4                       | A tract of land in the NW <sup>1</sup> / <sub>4</sub><br>of the NE <sup>1</sup> / <sub>4</sub> of Section 4,<br>Urbana Township; 2708 N.<br>Cunningham Avenue,<br>Urbana, Illinois<br>PIN: 30-21-04-201-001 | Michael<br>Bryant, dba<br>4ME INC/<br>Black Jack's<br>2 | 05/05/17<br>05/25/17           | Change the Use to<br>establish a gaming<br>parlor, Black Jack's 2,<br>and to install 4 wall signs |
| 131-17-01                              | A 1.68 acre tract of land   | Eric and  | 05/11/17                       | Construct a single family   |
| AG-I                                   | located in the E ½ of the NE<br>¼ and the SE ¼ of Section<br>34, Sidney Township; 2180<br>County Road 600N, Sidney,<br>Illinois<br>PIN: 24-28-34-400-004  | Whitney<br>Kirby  | 05/18/17                       | home with attached garage   |
| 135-17-01                              | Lot 3, Morrissey Park   | Daniel and  | 05/15/17                       | Install an above ground   |
| R-2                                    | Subdivision, Section 23,<br>Champaign Township; 1502<br>Harrington Drive,<br>Champaign, Illinois<br>PIN: 03-20-23-376-008   | Gayla Pellum  | 05/18/17                       | swimming pool   |
| 135-17-02                              | A tract of land located in the  | Mark and  | 05/15/17                       | Construct a single family   |
| AG-1                                   | NW Corner of the W ½ of<br>the NE ¼ of Section 11,<br>Philo Township; 1635<br>County Road 1100N,<br>Urbana, Illinois<br>PIN: 19-27-11-200-008   | Lori<br>Lauchner  | 05/18/17                       | home  |
| *138-17-01                             | Under review  |   |                                |   |
| *138-17-02                             | Issued June 2, 2017   |   |                                |   |
| *138-17-03                             | Issued June 2, 2017   |   |                                |   |
| *139-17-01                             | Issued June 1, 2017   |   |                                |   |
| *142-17-01                             | Under review  | -   |                                |   |
| *142-17-02                             | Under review  |   |                                | ana an  |
| *146-17-01                             | Under review  |   |                                |   |
|  | Amended fee required  |   |                                |   |
| *150-17-01                             |   |   |                                |   |
| *150-17-01<br>*150-17-02<br>*151-17-01 | Amended fee required<br>Under review  |   |                                |   |

# APPENDIX A. ZONING USE PERMIT ACTIVITY IN MAY 2017

\*received and reviewed, however, not approved during reporting month

| Permit<br>Number;<br>Zoning; | Property Description;<br>Address; PIN             | Owner<br>Name  | Date Applied<br>Date Approved<br>Date of Final<br>Stabilization | Project<br>(Related Zoning<br>Case) |
|------------------------------|---|----------------|---|-------------------------------------|
| 302-15-01                    | A tract of land located in                        | Eastern Illini | 10/29/15  | Construct an                        |
|                              | the NE ¼ of Section 34,                           | Electric Coop  | 05/18/16  | electrical substation               |
| I-1                          | Tolono Township; 981                              |                |   |                                     |
|                              | County Road 700N,                                 |                |   |                                     |
|                              | Tolono, Illinois                                  |                |   |                                     |
|                              | PIN: Pt. of 29-26-34-100-                         |                |   |                                     |
|                              | 006   | ~ .            |   |                                     |
| 155-16-02                    | A 53.79 acre tract of land                        | Champaign      | 06/03/16  | Construct a parking                 |
| CD                           | located in the NW ¼ of                            | County Fair    | 08/10/16  | lot and bus shelter                 |
| CR                           | Section 8, Urbana                                 | Association    |   |                                     |
|                              | Township; 1206 N. Coler                           |                |   |                                     |
|                              | Avenue, Urbana, Illinois<br>PIN: 30-21-08-176-001 |                |   |                                     |
| 195-16-01                    | A 53.79 acre tract of land                        | Champaign      | 07/13/16  | Construct a detached                |
| 195-10-01                    | located in the NW ¼ of                            | County Fair    | 08/02/16  | storage shed                        |
| CR                           | Section 8, Urbana                                 | Association    | 00/02/10  | storage sheu                        |
| Cit                          | Township; 1206 N. Coler                           | Association    |   |                                     |
|                              | Avenue, Urbana, Illinois                          |                |   |                                     |
|                              | PIN: 30-21-08-176-001                             |                |   |                                     |
| 97-17-01                     | Lot 12, Lincolnshire Fields                       | Tim and Toni   | 04/07/17  | Construct a single                  |
|                              | West I Subdivision, Section                       | Hoerr          | 04/27/17  | family home with                    |
| R-1                          | 21, Champaign Township;                           |                |   | attached garage and                 |
|                              | 3912 Clubhouse Drive,                             |                |   | detached pool house                 |
|                              | Champaign, Illinois                               |                |   |                                     |
|                              | PIN: 03-20-21-301-012                             |                |   |                                     |

# APPENDIX B. ACTIVE LAND DISTURBANCE EROSION CONTROL PERMITS

| Date     | Permit<br>Number | Property Description;<br>Address; PIN  | Project<br>(Related Zoning Case)  |
|----------|------------------|--|---|
| 05/18/17 | 56-16-01         | A tract of land located in the SW<br>Corner of the NW ¼ of the NE ¼ of<br>Section 20, St. Joseph Township;<br>1476 County Road 1950E, St. Joseph,<br>Illinois<br>PIN: 28-2-20-200-009                                      | An addition to an existing single<br>family home (and a previously<br>constructed addition to an existing<br>detached storage shed) |
| 05/18/17 | 289-15-01        | A tract of land being a part of the N <sup>1</sup> / <sub>2</sub><br>of the SE <sup>1</sup> / <sub>4</sub> of Section 26, St. Joseph<br>Township; 1336 County Road 2250E,<br>St. Joseph, Illinois<br>PIN: 28-22-26-402-003 | A detached garage   |
| 05/18/17 | 123-16-01        | Lot 11 of Countryside 2 <sup>nd</sup> Subdivision,<br>Section 12, Urbana Township; 1108<br>N. Cottonwood Road, Urbana, Illinois<br>PIN: 30-21-12-151-008   | A detached garage/storage shed  |
| 05/18/17 | 110-16-01        | Part of the NW 1/4 of the NW 1/4 of<br>Section 36, Somer Township; 3802 N.<br>Cottonwood Road, Urbana, Illinois<br>PIN: 25-15-36-100-014   | A ground mounted solar array  |
| 05/18/17 | 295-15-01        | Lot 1, Seventh Day Adventist<br>Subdivision #2, Section 8, Champaign<br>Township; 604 N. Rising Road,<br>Champaign, Illinois<br>PIN: 03-20-08-102-002  | A detached garage   |

# APPENDIX C. ZONING COMPLIANCE CERTIFICATES ISSUED IN MAY 2017

# MONTHLY REPORT for JUNE 2017<sup>1</sup>

# Champaign County Department of PLANNING & ZONING

Brookens Administrative Center 1776 E. Washington Street Urbana, Illinois 61802

(217) 384-3708 zoningdept@co.champaign.il.us www.co.champaign.il.us/zoning

# Zoning Cases

The distribution of cases filed, completed, and pending is detailed in Table 1. No zoning cases were filed in June and one case was filed in June 2016. The average number of cases filed in June in the preceding five years was 3.0.

Two Zoning Board of Appeals (ZBA) meetings were held in June and four cases were completed and one case was withdrawn. Two ZBA meetings were held in June 2016 and five cases were completed and one case was withdrawn. The average number of cases completed in June in the preceding five years was 2.0.

By the end of June there were 12 cases pending. By the end of June 2016 there were 24 cases pending.

| Type of Case  |                | ne 2017<br>A meeting |                | June 2016<br>2 ZBA meetings |  |
|---|----------------|----------------------|----------------|-----------------------------|--|
|   | Cases<br>Filed | Cases<br>Completed   | Cases<br>Filed | Cases<br>Completed          |  |
| Variance  | 0              | 1                    | 1              | 2†                          |  |
| SFHA Variance   | 0              | 0                    | 0              | 0                           |  |
| Special Use   | 0              | 2**                  | 0              | 1                           |  |
| Map Amendment   | 0              | 0                    | 0              | 1                           |  |
| Text Amendment  | 0              | 0                    | 0              | 0                           |  |
| Change of Non-conforming Use  | 0              | 0                    | 0              | 0                           |  |
| Administrative Variance   | 0              | 2                    | 0              | 2                           |  |
| Interpretation / Appeal   | 0              | 0                    | 0              | 0                           |  |
| TOTALS  | 0              | 5                    | 1              | 6                           |  |
| Total cases filed (fiscal year)   | 13             | 3 cases              | 23             | B cases                     |  |
| Total cases completed (fiscal year)   | 14             | l cases              | 17             | 7 cases                     |  |
| Case pending*   | 12             | 2 cases              | 19             | cases                       |  |
| * Cases pending includes all cases<br>** One SUP case was withdrawn in<br>†One Variance case was withdraw | n June 20      | 17                   | ses filed      |                             |  |

# Table 1. Zoning Case Activity in June 2017 & June 2016

<sup>1</sup> Note that approved absences, sick days, and one part-time temporary employee resulted in an average staffing level of 100% or the equivalent of 5.0 full time staff members (of the 5 authorized) present on average for each of the 22 work days in June.

# Subdivisions

No County subdivision application was received in June. One municipal subdivision plat was reviewed for compliance with County zoning in June.

# **Zoning Use Permits**

A detailed breakdown of permitting activity appears in Table 2. A list of all Zoning Use Permits issued for the month is at Appendix A. Permitting activity in June can be summarized as follows:

- 21 permits for 14 structures were approved in June compared to 25 permits for 19 structures in June 2016. The five-year average for permits in June in the preceding five years was 23.
- 29 months out of the last 60 months have equaled or exceeded the five-year average for number of permits (including March 2017, February 2017, January 2017, November 2016, August 2016, June 2016, May 2016, April 2016, March 2016, February 2016, December 2015, October 2015, July 2015, June 2015, January 2015, December 2014, October 2014, August 2014, July 2014, June 2014, May 2014, March 2014, November 2013, August 2013, July 2013, June 2013, December 2012, October 2012, and September 2012).
- 6.0 days was the average turnaround (review) time for complete initial residential permit applications in June.
- \$1,197,093 was the reported value for the permits in June compared to a total of \$3,084,650 in June 2016. The five-year average reported value for authorized construction in June was \$4,124,480.
- 30 months in the last 60 months have equaled or exceeded the five-year average for reported value of construction (including April 2017, March 2017, November 2016, October 2016, September 2016, August 2016, May 2016, April 2016, March 2016, February 2016, January 2016, September 2015, July 2015, June 2015, December 2014, October 2014, June 2014, May 2014, March 2014, February 2014, November 2013, September 2013, July 2013, June 2013, March 2013, January 2013, November 2012, August 2012, and September 2012).
- \$3,251 in fees were collected in June compared to a total of \$3,345 in June 2016. The five-year average for fees collected in June was \$4,912.
- 30 months in the last 60 months have equaled or exceeded the five-year average for collected permit fees (including May 2017, March 2017, January 2017, November 2016, October 2016, August 2016, April 2016, March 2016, February 2016, January 2016, December 2015, October 2015, September 2015, July 2015, January 2015, December 2014, November 2014, October 2014, August 2014, July 2014, June 2014, May 2014, March 2014, February 2014, August 2013, July 2013, February 2013, January 2013, October 2012, and September 2012).

|   | C     | URRENT M  | ONTH        | FIS    | CAL YEAR  | TO DATE      |
|---|-------|-----------|-------------|--------|-----------|--------------|
| PERMITS   | #     | Total Fee | \$ Value    | #      | Total Fee | \$ Value     |
| AGRICULTURAL:<br>Residential  | 1     | 0         | 129543      | 4      | 0         | 656363       |
| Other   |       |           |             | 11     | 0         | 1060461      |
| SINGLE FAMILY Resid.:<br>New - Site Built                               | 1     | 693       | 350000      | 11     | 8001      | 3443175      |
| Manufactured  |       |           |             | 2      | 177       | 198840       |
| Additions   | 6     | 854       | 139500      | 17     | 3458      | 595461       |
| Accessory to Resid.   | 3     | 803       | 108000      | 23     | 6505      | 883869       |
| TWO-FAMILY Residential  |       |           |             |        |           |              |
| Average turn-around<br>approval time for the<br>above permit categories |       |           | 6 days      |        |           |              |
| MULTI - FAMILY<br>Residential   |       |           |             |        |           |              |
| HOME OCCUPATION:<br>Rural   |       |           |             |        | -         |              |
| Neighborhood  | 1     | 0         | 0           | 6      | 0         | 0            |
| COMMERCIAL: New   |       |           |             |        |           |              |
| Other   | 1     | 228       | 110000      | 1      | 228       | 110000       |
| INDUSTRIAL: New   |       |           |             |        | 1.        |              |
| Other   | 1     | 305       | 340000      | 3      | 3595      | 2805000      |
| OTHER USES: New   |       |           |             | 3      | 562       | 2850000      |
| Other   |       |           |             |        |           |              |
| SIGNS   | 1     | 66        | 1000        | 3      | 296       | 27460        |
| TOWERS (Incl. Acc. Bldg.)   |       |           |             | 2      | 600       | 196000       |
| OTHER PERMITS   | 6     | 302       | 19050       | 16     | 990       | 59250        |
| TOTAL APPROVED<br>*21 permits were issued for 14                        | 21/14 | \$3,251   | \$1,197,093 | 102/80 | \$24,412  | \$12,885,879 |

# Table 2. Zoning Use Permits Approved in June 2017

\*21 permits were issued for 14 structures in June 2017; 14 permits require inspection and Compl. Certif. • 102 permits have been issued for 80 structures since 1/1/17

**NOTE**: Home occupations and Other permits (change of use, temporary use) total 15 since 1/1/17, (this number is not included in the total number of structures).

There were 19 Zoning Use Permit Apps. received in June 2017 and 9 were approved.

12 Zoning Use Permit App.s approved in June 2017 had been received in prior months.

- There were also 6 lot split inquiries and 306 other zoning inquiries in June.
- 2 new rural address were issued in June and 2 existing rural addresses were changed
- Minutes for two ZBA meetings were transcribed in June.

# **Conversion of Best Prime Farmland**

Table 3 summarizes conversion of Best Prime Farmland as a result of any County zoning approval so far in 2017.

# Table 3. Best Prime Farmland Conversion in 2017

|  | June 2017              | 2017 to date |
|--|------------------------|--------------|
| <b>Zoning Cases</b> . Approved by the ZBA, a Zoning Case June authorize a new principal use on Best Prime Farmland that was previously used for agriculture.   | 0.0 acres <sup>3</sup> | 2.00 acres   |
| Subdivision Plat Approvals. Approved by the<br>County Board outside of ETJ areas, a subdivision<br>approval June authorize the creation of new Best<br>Prime Farmland lots smaller than 35 acres:<br>Outside of Municipal ETJ areas <sup>1</sup>   | 0.0 acre               | 0.0 acre     |
| Within Municipal ETJ areas <sup>2</sup>  | 0.0 acre               | 0.0 acre     |
| <b>Zoning Use Permits.</b> Approved by the Zoning Administrator, a Permit June authorize a new non-agriculture use on a lot that did not previously exist or was not previously authorized in either a zoning case or a subdivision plat approval. | 0.0 acres              | 0.0 acres    |
| Agricultural Courtesy Permits  | 0.0 acre               | 6.6 acres    |
| TOTAL  | 0.0 acres              | 8.6 acres    |
| NOTES<br>1. Plat approvals by the County Board.<br>2. Municipal plat approvals.  |                        |              |

# **Zoning Compliance Inspections**

- No zoning compliance inspections were made in June.
- No zoning compliance certificates were issued in June. The 2017 budget anticipated a total of 275 compliance inspections and certificates for an average of 5.3 certificates per week. However, compliance inspections are typically done by temporary staffing and all temporary staffing continues to be needed to prepare the MS4 Storm Sewer System Map. Temporary staffing will resume compliance inspections after the MS4 Storm Sewer System Map has been completed.

# **Zoning and Nuisance Enforcement**

Table 4 contains the detailed breakdown of enforcement activity for June 2017 and can be summarized as follows:

- 7 new complaints were received in June compared to 10 complaints that were received in June 2016. Four complaints were referred to other agencies in June and one was referred to another agency in June 2016.
- 18 enforcement inspections were conducted in June compared to 27 inspections in June 2016. None of the June 2017 inspections were for new complaints.
- 1 contact was made prior to written notification in June and none were made in June 2016.
- 19 initial investigation inquiries were made in June for an average of 4.8 per week in June. The 2017 budget anticipates an average of 9.6 initial investigation inquiries per week.
- No First Notices and No Final Notices were issued in June and in June 2016 there were 4 First Notice and no Final Notices issued. The 2017 budget anticipated a total of 39 First Notices for 2017.
- One case was referred to the State's Attorney's Office in June and no cases were referred in June 2016. The 2017 budget anticipated a total of 2 cases to be forwarded to the State's Attorney's Office in 2017.
- Two cases were resolved in June and 2 cases were resolved in June 2016. The 2017 budget anticipated a total of 70 resolved cases in 2017.
- 345 cases remain open at the end of June compared to 333 open cases at the end of June 2016.
- In addition to the activities summarized in Table 4, other activities of Enforcement staff in June included the following:
  - 1. Answering phones and helping customers when needed due to unavailability or absence of Zoning Technicians.
  - 2. Coordinated with land owners, complainants, and the State's Attorney's Office regarding enforcement cases that have been referred to the State's Attorney's. Office and particularly those cases that involve dangerous structures.
  - 3. Continued coordinating with the Attorney General's Office regarding the clean-up of the Pleasant Plains Manufactured Home Park including one inspection.
  - 4. Researched Ordinance requirements and contacted the State's Attorney's Office for legal issues regarding a proposed reuse of the Carroll Community Center.
  - 5. Followed up on a complaint about a bad tile in Mayview.
  - 6. Researched enforcement cases back to 1990 regarding a property in Dewey on which there is a pending permit application.

# APPENDIX

# A Zoning Use Permit Activity In June 2017

B Active Land Disturbance Erosion Control Permits In The Champaign County MS4 Jurisdictional Area

| TADIC 4. FUIDICE            | FILM CERTERIC ACUVILY DUTING JUIE 2017 | Iny Dul | unt gui | 1107 9 |       |      |          | 1 1000 |      |      | 2     |      |      |                  |
|-----------------------------|--|---------|---------|--------|-------|------|----------|--------|------|------|-------|------|------|------------------|
|                             | FY2016                                 | Jan.    | Feb.    | March  | April | May  | June     | July   | Aug. | Sep. | Oct.  | Nov. | Dec. | TOTALS           |
|                             | TOTALS <sup>1</sup>                    | 2017    | 2017    | 2017   | 2017  | 2017 | 2017     | 2017   | 2017 | 2017 |       |      |      | FY2017           |
| Complaints                  | 60                                     | 7       | ß       | 2      | 7     | 3    | 7        |        |      |      |       |      |      | 34               |
| Received                    |  |         |         |        |       |      |          |        |      |      |       |      |      |                  |
| Initial Complaints          | 7                                      | 0       | 0       | 0      | 0     | S    | 4        |        |      |      |       |      |      | 7                |
| <b>Referred to Others</b>   |  |         |         |        |       |      |          |        |      |      |       |      |      |                  |
| Inspections                 | 400                                    | 62      | 12      | 26     | 11    | 37   | 184      |        |      |      |       |      |      | 166 <sup>5</sup> |
| Phone Contact               | 12                                     | 0       | 1       | 2      | 2     | 0    | -        |        |      |      |       |      |      | 9                |
| Prior to Notice             |  |         |         |        |       |      | có.      |        |      |      |       |      |      | )                |
| First Notices               | 22                                     | 2       | 1       | 2      | 0     |      | 0        |        |      |      |       |      |      | 9                |
| Issued                      |  |         |         |        |       |      | 8        |        | 2    |      |       |      |      | •                |
| Final Notices               | 1                                      | 1       | 0       | 2      | 0     | 2    | 0        |        |      |      |       |      |      | S                |
| Issued                      |  |         |         |        |       |      | 2 (J) en |        |      |      | 1005/ |      |      | l                |
| Referrals to State's        | 0                                      | 0       | 0       | 1      | 0     | -    | 1        |        |      |      |       |      |      | ß                |
| Attorney                    |  |         |         |        |       |      |          |        |      |      |       |      |      | 24401            |
| Cases Resolved <sup>2</sup> | 50                                     | 1       | 0       | 2      | 1     | -    | 26       |        |      |      |       |      |      | 77               |
|                             |  |         |         | ~      |       |      |          |        |      |      |       |      |      |                  |
| Open Cases <sup>3</sup>     | 323                                    | 329     | 332     | 337    | 343   | 345  | 350      |        |      |      |       |      |      | 350 <sup>8</sup> |
| Notes                       |  |         |         |        |       |      |          |        |      |      |       |      |      | 2                |

# Table 4. Enforcement Activity During June 2017

Total includes cases from previous years. ÷

- Resolved cases are cases that have been inspected, notice given, and violation is gone, or inspection has occurred and no violation has been found to occur on the property. N
- Open Cases are unresolved cases and includes any case referred to the State's Attorney or new complaints not yet investigated. m
- 0 inspections of the 18 performed were for the 7 complaints received in June, 2017. 4
- 31 inspections of the 166 inspections performed in 2017 were for complaints received in 2017. ហ
- None of the resolved cases for June, 2017, were received in June, 2017. <u>ن</u>
- 3 of the cases resolved in FY 2017 were for complaints that were also received in FY 2017. 2.
- Total open cases include 24 cases that have been referred to the State's Attorney, some of which were referred as early as 2001. œ

| Rantoul, Illinois<br>PIN: 20-09-21-200-011Alexander<br>Wilson, dba<br>Big Rig<br>Diesel<br>Services,<br>LLC, lesseeServices, LLC, and t<br>install 1 wall sign138-17-02The North 270' of the West<br>162.22' and the East 60' of<br>the North 270' of Lot 4 in<br>Sangamon Valley<br>Subdivision, Section 35,<br>Newcomb Township; 491<br>County Road 2500N,<br>Mahomet, Illinois<br>PIN: 16-07-32-226-007Os/18/17<br>Huld Buls<br>and Gary<br>HulsConstruct a covered<br>porch addition to an<br>existing single family<br>home138-17-03The West ½ of the SW ¼ of<br>Section 23, Rantoul<br>PIN: 16-07-32-0001Hilda Huls<br>and Gary<br>Huls05/18/17<br>06/02/17Place a manufactured<br>home on the subject<br>property139-17-01Lots I and 2 of Pete<br>Johnson's Subdivision;<br>B-4Eldean<br>Section 21, Rantoul, IL<br>PIN: 20-09-21-200-01105/19/17<br>Bergman,<br>owner/ Horn<br>Insulation,<br>lesseeCharge the Use to<br>establish a warehous<br>a contractor as a sec<br>principal use in a<br>separate building on<br>subject property142-17-01Lot 10, Lake Park<br>Subdivision, Section 36,<br>Champaign Township; 10<br>Lake Park Road, Champaign,<br>IllinoisSteve<br>Willoughby05/22/17<br>06/26/17Construct a garage<br>addition to an existin<br>single family home v<br>attached garage | Permit<br>Number | Zoning District;<br>Property Description;<br>Address; PIN   | Owner<br>Name  | Date Applied,<br>Date Approved                              | Project<br>(Related Zoning Case)   |
|--|------------------|---|--|---|--|
| B-4Rantoul Township; 1503<br>County Road 2700N,<br>Rantoul, Illinoisowner/ Kyle<br>Britt &<br>AlexanderAutomobile Repair<br>Facility, Big Rig Die<br>Services, LLC, and t<br>install 1 wall sign138-17-02The North 270' of the West<br>162.22' and the East 60' of<br>the North 270' of Lot 4 in<br>Sangamon Valley<br>Subdivision, Section 35,<br>Newcomb Township; 491<br>County Road 2500N,<br>Mahomet, Illinois<br>PIN: 16-07-32-226-007Connie05/18/17<br>06/02/17Construct a covered<br>porch addition to an<br>existing single family<br>  | 27-17-01         | Lot 2 of Pete Johnson's   | <ul> <li>The second se<br/>Second second sec</li></ul> | Fib. 76 NOTES 2012 (2012) 2012                              | Manage of the second seco |
| 138-17-02The North 270' of the West<br>162.22' and the East 60' of<br>the North 270' of Lot 4 in<br>Sangamon Valley<br>  | B-4              | Rantoul Township; 1503<br>County Road 2700N,<br>Rantoul, Illinois   | owner/ Kyle<br>Britt &<br>Alexander<br>Wilson, dba<br>Big Rig<br>Diesel<br>Services,   |   | Automobile Repair<br>Facility, Big Rig Diesel<br>Services, LLC, and to<br>install 1 wall sign<br>CASE: 872-S-17 and  |
| AG-1Section 23, Rantoul<br>Township; 1608 County<br>Road 2600N, Rantoul, IL<br>PIN: 20-09-23-300-001and Gary<br>Huls06/02/17home on the subject<br>property139-17-01Lots 1 and 2 of Pete<br>Johnson's Subdivision;<br>Section 21, Rantoul<br>Township; 1503 County<br>Road 2700N, Rantoul, IL<br>PIN: 20-09-21-200-011Eldean<br>Bergman,<br>owner/ Horn<br>Insulation,<br>lessee05/19/17Change the Use to<br>establish a warehous<br>a contractor as a sect<br>principal use in a<br>separate building on<br>subject property142-17-01Lot 10, Lake Park<br>Subdivision, Section 36,<br>Champaign Township; 10<br>Lake Park Road, Champaign,<br>IllinoisSteve<br>Willoughby05/22/17<br>06/26/17Construct a garage<br>addition to an existin<br>single family home w<br>attached garage  | CR               | 162.22' and the East 60' of<br>the North 270' of Lot 4 in<br>Sangamon Valley<br>Subdivision, Section 35,<br>Newcomb Township; 491<br>County Road 2500N,<br>Mahomet, Illinois<br>PIN: 16-07-32-226-007 | Connie<br>Huddleston   | 06/02/17  | porch addition to an<br>existing single family<br>home   |
| B-4Johnson's Subdivision;<br>Section 21, Rantoul<br>Township; 1503 County<br>Road 2700N, Rantoul, IL<br>PIN: 20-09-21-200-011Bergman,<br>owner/ Horn<br>Insulation,<br>lessee06/01/17establish a warehouse<br>a contractor as a sector<br>principal use in a<br>separate building on<br>subject property142-17-01Lot 10, Lake Park<br>Subdivision, Section 36,<br>Champaign Township; 10<br>Lake Park Road, Champaign,<br>IllinoisSteve05/22/17<br>06/26/17Construct a garage<br>addition to an existin<br>single family home w<br>attached garage   |                  | Section 23, Rantoul<br>Township; 1608 County<br>Road 2600N, Rantoul, IL   | and Gary   | 10042003-0220-04-054-04-04-04-04-04-04-04-04-04-04-04-04-04 | home on the subject  |
| Township; 1503 County<br>Road 2700N, Rantoul, IL<br>PIN: 20-09-21-200-011Insulation,<br>lesseeprincipal use in a<br>separate building on<br>subject property142-17-01Lot 10, Lake Park<br>Subdivision, Section 36,<br>   |                  | Lots 1 and 2 of Pete<br>Johnson's Subdivision;  | Bergman,   |   | Change the Use to establish a warehouse for  |
| 142-17-01Lot 10, Lake ParkSteve05/22/17Construct a garageSubdivision, Section 36,<br>R-1Champaign Township; 10<br>Lake Park Road, Champaign,<br>IllinoisWilloughby06/26/17addition to an existin<br>   | B-4              | Township; 1503 County<br>Road 2700N, Rantoul, IL  | Insulation,  |   | separate building on the subject property CASE: 872-S-17 and   |
| Lake Park Road, Champaign,<br>Illinois attached garage   |                  | Subdivision, Section 36,  | < 0.552543636964 8.655   | 20M000042-000-004-00-000-00-000-000                         | Construct a garage addition to an existing   |
| PIN: 03-20-36-277-002  | K-1              | Lake Park Road, Champaign,  |  |   |  |
| Land Disturbance Erosion Control Permit also required  | Land D           |   | ermit also requ  | ired  |  |

# APPENDIX A. ZONING USE PERMITS ACTIVITY IN JUNE 2017

| Permit<br>Number | Zoning District;<br>Property Description;<br>Address; PIN   | Owner<br>Name | Date Applied,<br>Date Approved | Project<br>(Related Zoning Case)       |
|------------------|---|---------------|--------------------------------|--|
| 142-17-02        | A portion of Lot 10 of  | Nicholas      | 05/22/17                       | Construct a detached                   |
|                  | Flessner Subdivision,   | Dillon        | 06/08/17                       | garage/workshop                        |
| R-1              | Section 3, Urbana Township;<br>2804 E. Concord Road,<br>Urbana, Illinois<br>PIN: 30-21-03-451-003 |               |                                |  |
| 146-17-01        | A 270 acre tract of land  | Champaign     | 05/26/17                       | A Temporary Use for a                  |
|                  | located in the S 1/2 of Section   | County        | 06/07/17                       | Fireworks Display, July                |
| CR               | 11 and the N 1/2 of Section   | Forest        |                                | 4, 2017 (rain date July 5,             |
|                  | 14, Mahomet Township; 109   | Preserve      |                                | 2017)                                  |
|                  | S. Lake of the Woods Road,<br>Mahomet, Illinois<br>PIN: 15-3-11-376-002                           | District      |                                |  |
| 150-17-01        | A tract of land located in the  | James North   | 05/30/17                       | A Temporary Use to                     |
|                  | SW Corner of the SE 1/4 of  |               | 06/16/17                       | establish a Fireworks                  |
| CR               | Section 14, Newcomb   |               |                                | Display on July 1, 2017                |
|                  | Township; 2701 County   |               |                                | ······································ |
|                  | Road 500E, Mahomet, IL  |               |                                |  |
|                  | PIN: 16-07-14-400-003   |               |                                |  |
| 150-17-02        | A tract of land being the   | Pear Tree     | 05/30/17                       | A Temporary Use for a                  |
|                  | South <sup>1</sup> / <sub>2</sub> of the SW <sup>1</sup> / <sub>4</sub> of the                    | Estate        | 06/27/17                       | Fireworks Display on                   |
| AG-2             | NW ¼ of Section 14,   |               |                                | August 19, 2017                        |
|                  | Hensley Township; 2150  |               |                                |  |
|                  | County Road 1000E,  |               |                                |  |
|                  | Champaign, Illinois   |               |                                |  |
| 151-17-01        | Tract B of a Plat of Survey of  | Rose Heating  | 05/31/17                       | Place a wall sign on the               |
|                  | the SW 1/4 of Section10,  | and Air       | 06/12/17                       | subject property                       |
| I-1              | Urbana Township; 2207 E.  | Conditioning  |                                |  |
|                  | University Avenue, Urbana,  |               |                                |  |
|                  | Illinois  |               |                                |  |
|                  | PIN: 30-21-10-352-004   |               |                                |  |
| 152-17-01        | Lot 138 of Lincolnshire   | Rick Steward  | 06/01/17                       | Construct an addition to               |
|                  | Fields NE, Section 21,  |               | 06/13/17                       | an existing single family              |
| R-1              | Champaign Township; 3210  |               |                                | home                                   |
| 2010 CU          | Stoneybrook Drive,  |               |                                |  |
|                  | Champaign, Illinois   |               |                                |  |
|                  | PIN: 03-20-21-402-020   |               |                                |  |
|                  | Disturbance Erosion Control P   |               |                                |  |

# APPENDIX A. ZONING USE PERMITS ACTIVITY IN JUNE 2017

\*received and reviewed, however, not approved during reporting month

| Permit<br>Number  | Zoning District;<br>Property Description;<br>Address; PIN  | Owner<br>Name  | Date Applied,<br>Date Approved | Project<br>(Related Zoning Case)   |
|-------------------|--|--|--------------------------------|--|
| 156-17-01<br>R-2  | Lot 236, Scottswood 5 <sup>th</sup><br>Subdivision, Section 15,<br>Urbana Township; 2421 E.<br>Nevada Street, Urbana, IL<br>PIN: 30-21-15-179-011                        | Jin Lei  | 06/05/17<br>06/13/17           | Construct a detached garage  |
| 157-17-01<br>CR   | A tract of land located in the<br>NW ¼ of the NW ¼ of<br>Section 6, South Homer<br>Township; 1198 County<br>Road 2400E, St. Joseph, IL<br>PIN: 26-29-06-100-045          | David Miller   | 06/06/17<br>06/16/17           | Construct a single family<br>home with attached<br>garage  |
| 159-17-01<br>I-2  | Los 63 and 64 of Fred C.<br>Carroll's Subdivision,<br>Section 9, Urbana Township;<br>1309 E. Kerr Avenue,<br>Urbana, Illinois<br>PIN: 30-21-09-177-007 &<br>008          | Mathis<br>McCartney<br>Partnership   | 06/08/17<br>06/16/17           | Reconstruct a portion of<br>a warehouse building<br>destroyed by fire and to<br>construct an addition to<br>the warehouse building |
| *165-17-01<br>FP  | Under review   |  |                                |  |
| 166-17-01<br>R-1  | Lot 2 of a Replat of Lots 2<br>and 3 of Flessner<br>Subdivision; 2908 E. Perkins<br>Road, Urbana, Illinois<br>PIN: 30-21-03-477-016                                      | Allen and<br>Janice<br>Mansfield   | 06/15/17<br>06/22/17           | Construct a covered deck<br>addition to an existing<br>single family home  |
| 170-17-01<br>R-1  | Lot 58 of Spring Lake<br>Subdivision, Section 17,<br>Mahomet Township; 1708<br>W. Hickory Dr, Mahomet, IL<br>PIN: 15-13-17-376-007                                       | David<br>Williams  | 06/19/17<br>06/22/17           | Construct two porch<br>additions to an existing<br>single family home  |
| 170-17-02<br>AG-1 | A tract of land located in the<br>SW Corner of the SW ¼ of<br>the SW ¼ of Section 22, East<br>Bend Township; 904 County<br>Road 3200N, Dewey, IL<br>PIN: 10-02-22-00-006 | Richard<br>Anderson &<br>Christine<br>Tarant   | 06/19/17<br>06/22/17           | Construct an addition to<br>an existing detached<br>garage   |
| 171-17-01<br>B-2  | A 3.053 acre tract of land<br>being a Part of the SW ¼ of<br>Section 16, Scott Township;<br>304 S. Main Street,<br>Seymour, Illinois<br>PIN: 23-19-16-300-018            | Seymour Fire<br>Corporation  | 06/20/17<br>06/22/17           | Establish a Temporary<br>Use for a Fireworks<br>Display, July 4, 2017;<br>rain date, July 8, 2017                                  |
|                   | Disturbance Erosion Control P<br>ed and reviewed, however, n   | Carry Accesses of the constrained and the constrained of the constrain |                                | nth  |

# APPENDIX A. ZONING USE PERMITS ACTIVITY DURING JUNE, 2017

| Permit<br>Number | Zoning District;<br>Property Description;<br>Address; PIN                    | Owner<br>Name     | Date Applied,<br>Date Approved | Project<br>(Related Zoning Case)              |
|------------------|--|-------------------|--------------------------------|---|
| 173-17-01        | The West Tract of the Plat of<br>Survey of the Fink Tracts,                  | Dennis<br>Toeppen | 06/22/17<br>06/28/17           | Change the Use from farmland to a parking lot |
| B-3              | Section 24, Hensley<br>Township; address to be<br>assigned                   |                   |                                | and also construct the parking lot            |
| 174-17-01        | PIN: 12-14-24-200-011<br>Lot 9 of O.L. Johnson's 4 <sup>th</sup>             | Ken Peters        | 06/23/17                       | Construct a detached                          |
| 174-17-01        | Subdivision, Section 3,  | RenTelers         | 06/30/17                       | garage  |
| R-I              | Urbana Township; 2403<br>Mary Lou Drive, Urbana, IL<br>PIN: 30-21-03-328-007 |                   |                                | 66-   |
| *181-17-01       | Under review   |                   |                                |   |
| *181-17-02       | Under review   | 110.50 A          |                                |   |
| Land D           | Disturbance Erosion Control P  | ermit also requ   | ired                           | •   |
| *receiv          | ed and reviewed, however, n  | ot approved du    | ring reporting mo              | nth   |

# APPENDIX A. ZONING USE PERMITS ACTIVITY IN JUNE 2017

| Construct an          |
|-----------------------|
| electrical substation |
|                       |
|                       |
| <i>4</i>              |
|                       |
|                       |
| Construct a parking   |
| lot and bus shelter   |
|                       |
|                       |
|                       |
| -                     |
| Construct a detached  |
| storage shed          |
|                       |
|                       |
|                       |
| Constant - de 1       |
| Construct a single    |
| family home with      |
| attached garage and   |
| detached pool house   |
|                       |
|                       |

# APPENDIX B. ACTIVE LAND DISTURBANCE EROSION CONTROL PERMITS

.

| Date     | Permit<br>Number | Property Description;<br>Address; PIN  | Project<br>(Related Zoning Case)  |
|----------|------------------|--|---|
| 05/18/17 | 56-16-01         | A tract of land located in the SW<br>Corner of the NW ¼ of the NE ¼ of<br>Section 20, St. Joseph Township;<br>1476 County Road 1950E, St. Joseph,<br>Illinois<br>PIN: 28-2-20-200-009                                      | An addition to an existing single<br>family home (and a previously<br>constructed addition to an existing<br>detached storage shed) |
| 05/18/17 | 289-15-01        | A tract of land being a part of the N <sup>1</sup> / <sub>2</sub><br>of the SE <sup>1</sup> / <sub>4</sub> of Section 26, St. Joseph<br>Township; 1336 County Road 2250E,<br>St. Joseph, Illinois<br>PIN: 28-22-26-402-003 | A detached garage   |
| 05/18/17 | 123-16-01        | Lot 11 of Countryside 2 <sup>nd</sup> Subdivision,<br>Section 12, Urbana Township; 1108<br>N. Cottonwood Road, Urbana, Illinois<br>PIN: 30-21-12-151-008   | A detached garage/storage shed  |
| 05/18/17 | 110-16-01        | Part of the NW 1/4 of the NW 1/4 of<br>Section 36, Somer Township; 3802 N.<br>Cottonwood Road, Urbana, Illinois<br>PIN: 25-15-36-100-014   | A ground mounted solar array  |
| 05/18/17 | 295-15-01        | Lot 1, Seventh Day Adventist<br>Subdivision #2, Section 8, Champaign<br>Township; 604 N. Rising Road,<br>Champaign, Illinois<br>PIN: 03-20-08-102-002  | A detached garage   |